# Tuscany – Lucca **Comparto A+B** March 2025 ----

ß



Informazione pubblica - Public information

F

Territorial framework

Constraints/urban planning data/commitments

Photo book actual state

Development

\_\_\_\_

\_\_\_\_\_

Informazione pubblica - Public information

## Lucca (Comparto A+B)\_Territorial framework





LOCATION
----------

Piazza della Stazione, 55100, Lucca (LU)

#### **CURRENT STATE**

Partially occupied

DISTANCE TO			
•	Highway	Autostrada A11	2 km
•	<b>Central Station</b>	Lucca	400 m
•	Airport	Pisa-San Giusto «Galileo Galilei»	33 km





F

# Lucca (Comparto A+B) – Constraints/urban planning data/commitments

#### Restrictions

#### **ENVIRONMENTAL SURVEY**

#### tbd

#### CULTURAL INTEREST VERIFICATION DLgs. 42/2004

The building «Magazzino Merci» is subject to Cultural Interest

#### **RAIL RESTRICTIONS DPR 753/80**

Partially in area of restriction near the rail track

TFMI (IRRANI

#### INTERFERENCES

tbd

### **Urban Planning Data**

#### **Urban Planning Regulation**

The Urban Planning regulation allowed building rights of 9.000 sqm in the «Comparto A» with residential, commercial and offices use, while in the «Comparto B» is allowed the costruction of a mobility Hub with bus terminal and a parking area.

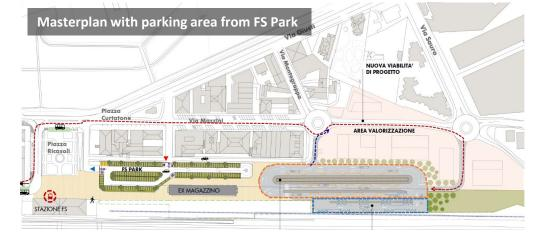
The Regional Plan from Tuscany Administration requires that is possible to change the urban planning use of the former railway areas only if developed by public mobility projects.

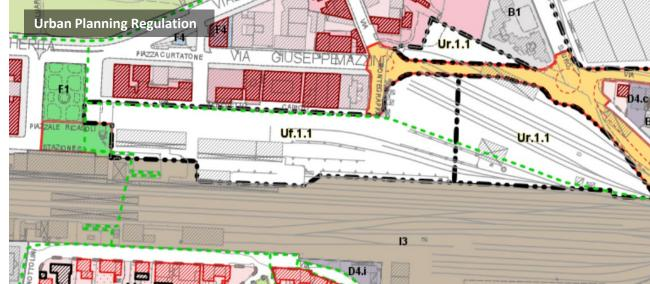
Residential (3.600 sqm), Commercial (1.800 sqm), Offices (3.600 sqm)



**Functional mix** 

**Building rights** 9.000 sqm





## Lucca (Comparto A+B) – Photo book current state



## **ASSET STRENGHTS**

- The site is located near the central station of Lucca and the historic center of the city
- The layout of the new HUB has been already shared with the public administration

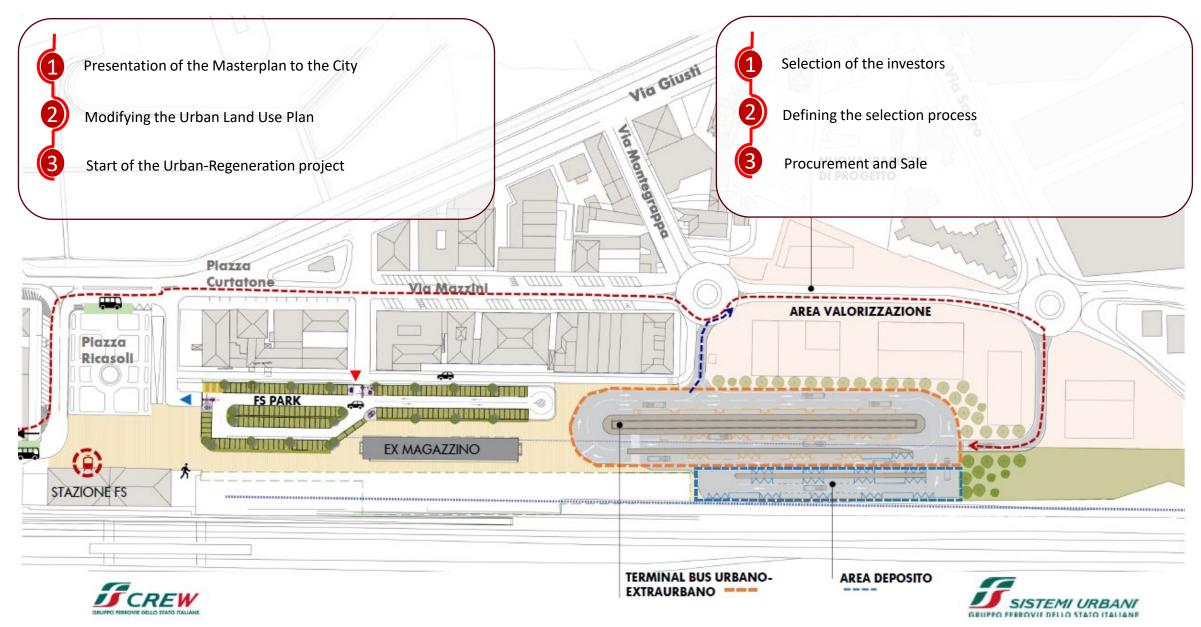




Informazione pubblica - Public information

F

## Lucca (Comparto A+B) – Development and Sale



F